## AL KHOZAMA INTERNATIONAL SCHOOL DAMMAM



**B.E.S.T. Group of Schools, K.S.A.**Affiliated to CBSE – New Delhi, Affiliation No: 5730019

#### WORKSHEET - 1 Grade – 5 Block 13 & 14

**Subject: Social Science** 

#### Fill in the blanks.

1. Map which follows	a particular theme is called as
	divides the Earth into Northern and Southern
hemispheres.  3. Equator is at	degree latitude.
4.66 ½ N latitude is	known as
5. The feature of a ma	ap which uses colours and symbols is
6. The title is an	of the map.
7. All parallel circles f	rom equator up to the poles are the
	_•
8. The	map shows landforms and water bodies.
9	is a picture of a place.
10.	tells us the directions in a map.

#### Write whether True or False

- 1. Indian Standard Time is 5 hours and 30 minutes ahead of GMT.
- 2. Maps are all same size.
- 3. The distance between the longitudes decreases steadily pole ward and become zero at the poles.
- 4. A map tells us more about a particular place.
- 5. There are 5 features of a map.
- 6. We can locate a place by looking at its latitude and longitude.
- 7. Local time remains as same as the Standard time.
- 8. The Eskimos who live in the North Pole, used driftwood, bones and pebbles to represent routes or trading grounds.
- 9. Map is the true representation of the Earth.
- Different types of maps tells us about different things about a place.

#### Name the following.

- Internationally accepted demarcation running between North Pole and South Pole.
- 2. A three-dimensional model of Earth.
- 3. The longitude which is adapted as the Indian Standard Meridian.
- 4. It divides Earth into Eastern and Western hemisphere.
- 5. In which hemisphere is the Tropic of Cancer located in?
- 6. Indian Standard Time is 5 hours and 30 minutes ahead of GMT.
- 7. Imaginary lines running from North to South Pole.
- 8. The Zone which receives maximum heat.
- 9. Number of longitudes of Earth.

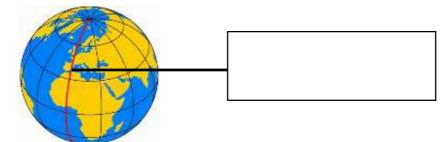
10. Imaginary lines of Earth which never meet

# Identify the picture and write 2 lines each.

1.



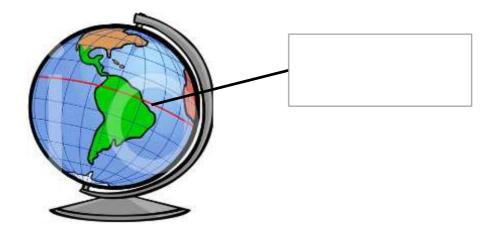
2.



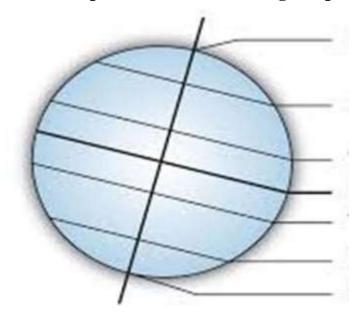
3.



4.



### I. Label the important latitudes in the given picture.



### II. Answer the following questions.

- 1. Name different types of maps. Write 1-2 sentences about each.
- 2. How does a legend or key help to read a map?
- 3. List 2-3 ways in which you will use a map or a globe.
- 4. List important longitudes and their significance.
- 5. In which hemisphere is India located? How do you know?

\*\*\*\*\*\*